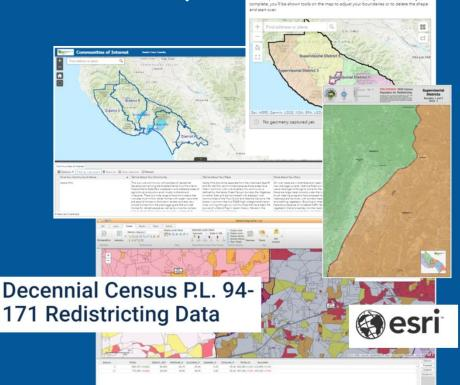
# Agenda Item 3. B. Redistricting Software



## Mapping Resources

- Community of Interest (COI) Form and Map
- Census Data for Redistricting
- Esri Redistricting Software
- Links to Resources





## Community of Interest - Form and Map



 $\bowtie$ 

Morgan Hill

A survey form for use in Santa Cruz County, CA Redistricting and mapping of Communities of Interest  A survey form for use in Santa Cruz County, CA Redistricting and mapping of Communities of Interest  A survey form for use in Santa Cruz County, CA Redistricting and mapping of Communities of Interest  A survey form for use in Santa Cruz County, CA Redistricting and mapping of Communities of Interest  A survey form for use in Santa Cruz County, CA Redistricting and mapping of Communities of Interest  A survey form for use in Santa Cruz County, CA Redistricting and mapping of Communities of Interest  A survey form for use in Santa Cruz County, CA Redistricting and mapping of Communities of Interest  A survey form for use in Santa Cruz County, CA Redistricting and mapping of Communities of Interest  A survey form for use in Santa Cruz County, CA Redistricting and mapping of Communities of Interest  A survey form for use in Santa Cruz County, CA Redistricting and mapping of Communities of Interest  A survey form for use in Santa Cruz County, CA Redistricting and mapping of Communities of Interest  A survey form for use in Santa Cruz County, Santa Cruz County	Communities of Interest - Santa Cruz County, CA	Give Your Community A Name:	Map Your Community of Interest
Your Name   Your Address   Your Address     Your Address     Your Phone Number     More About Your Story     More About Your Story     More about Your Story	A survey form for use in Santa Cruz County, CA Redistricting and	What are your shared interests? What brings you together? What is important to you and your	Zoom to the region of Santa Cruz County you'd like to map right corner of the map. Use a single click to start drawing a community outline. Use a double click to complete your ma complete, you'll be shown tools on the map to adjust your
Your Name       Tell Us About Your Place       Supervisorial District 3         Your Address       Are there nearby areas you want to be with? Are there nearby areas you don't want to be with? Why and why not? What are the streets or major geographic boundaries that physically site your community?       Supervisorial District 3         Your Address       2500       Esri, HERE, Garmin, USGS, NGA, EPA, USDA, NPS (Courded)         More About Your Story       More About Your Story       No geographic contruined uption			
Your Address Your Phone Number More About Your Story	Your Name	Tell Us About Your Place Are there nearby areas you want to be with? Are there nearby areas you don't want to be with? Why and why not? What are the streets or major geographic boundaries that physically site	Supervisional District S
*Your Phone Number	Your Address		Super
More About Your Story	*Your Phone Number	2500 //	Esri, HERE, Garmin, USGS, NGA, EPA, USDA, NPS   County of Santa
Is there anything else you can tell us about your community?		More About Your Story Is there anything else you can tell us about your community?	
*Your Email	*Your Email		

2500

of Santa Cruz County you'd like to map then click the tool in the upper ap. Use a single click to start drawing and a single click to draw your Jse a double click to complete your mapping. After double clicking to hown tools on the map to adjust your boundaries or to delete the shape

visorial District 1

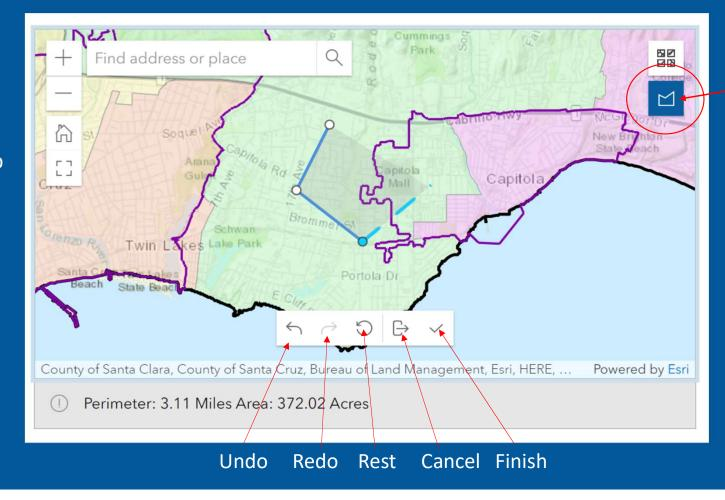
Supervisorial District

Supervisorial D

## Map your Community of Interest

Zoom in Zoom Out

Home Large Map



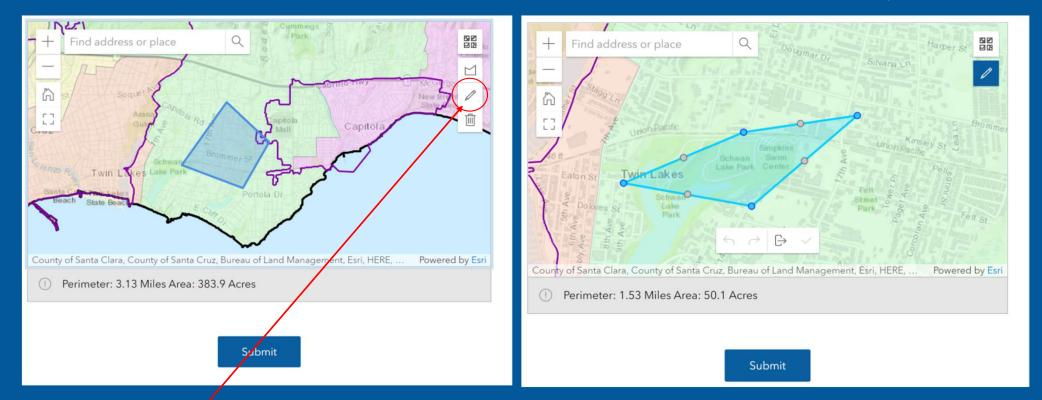
#### Basemap

Santa Cruz County

Start Drawing Click on Draw Button then click on the map and start drawing your shape. Then double click to end.

**REDISTRICTING 2021** 

### Map your Community of Interest



REDISTRICTING 2021

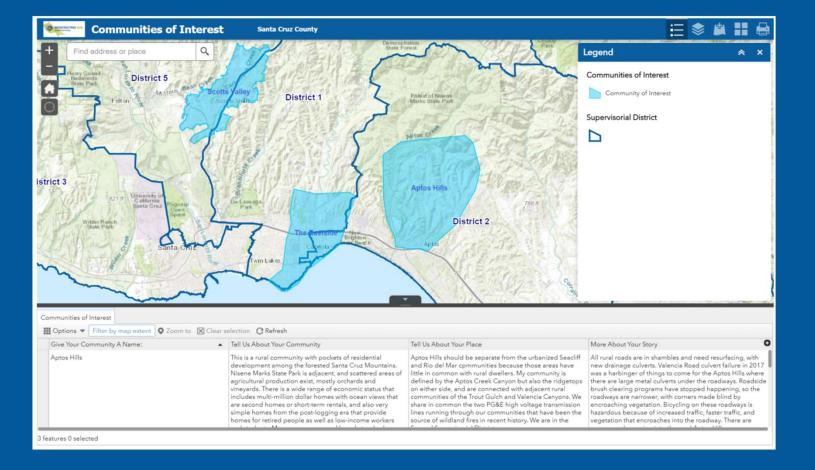
Santa Cruz County

The Edit tool will allow you to make adjustments to the boundary if needed, then when you are happy click the submit button to complete the form and mapping.

### Community of Interest Map

REDISTRICTING 2021 Santa Cruz County

The COI Surveys are combined into the Communities of Interest Map.

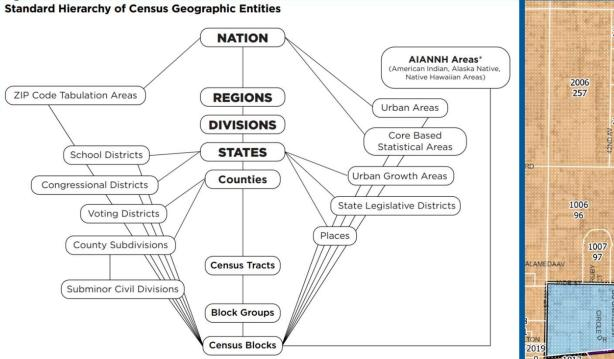


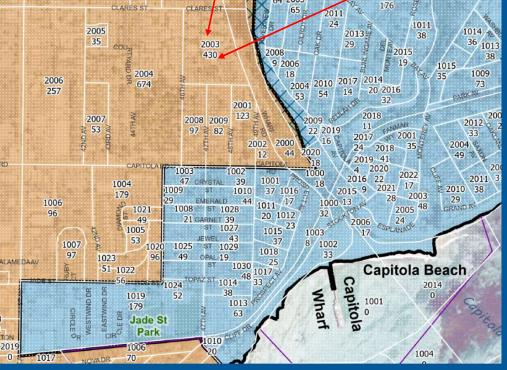
### Census Data



#### Census Geography

#### Census Blocks (block number - population)





### Data for Redistricting



#### 2020 Census State Redistricting Data (Public Law 94-171) Summary Files

Race

Hispanic or Latino, and Not Hispanic or Latino by Race Race for 18 Years and Over Hispanic or Latino, and Not Hispanic or Latino by Race for 18 Years and Over Group Quarters Population by Type Occupancy Status

#### **Other Sources of Data**

#### Communities of Interest

Jurisdictional boundaries (Cities, Census Designated Places, Fire, Water, etc.) Voter Registration and Statement of Vote on 2020 Census Blocks (Statewide Database) Citizen Voting Age Population on 2020 Census Block geography (Statewide Database)

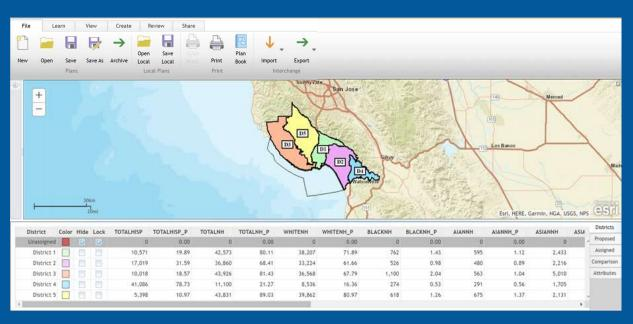
## Esri Redistricting Software

REDISTRICTING 2021

Esri Redistricting is a web-based software that enables the Redistricting Commission and citizens to complete and share regulation-compliant redistricting plans.

Esri Redistricting supports: Plan Creation Reporting Thematic Mapping





# Esri Redistricting Software

#### ✓ Plan Creation

Follow a step-by-step workflow to create, edit, view, and share your redistricting plans. Esri Redistricting is map-centric and easy to use. It will usher you through the process.

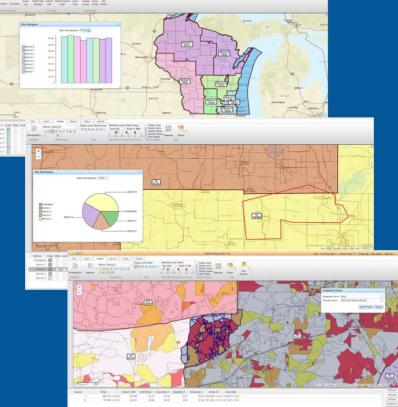
#### ✓ Reporting

Run, print, and share predefined reports to summarize data and compare potential plans. Create custom reports using any available variable that matters to your organization and your constituents.

#### ✓ Thematic maps

Create thematic maps using rich, authoritative data provided by Esri, including US Census data. Print and share your maps to better communicate your plans and differentiate between alternatives.

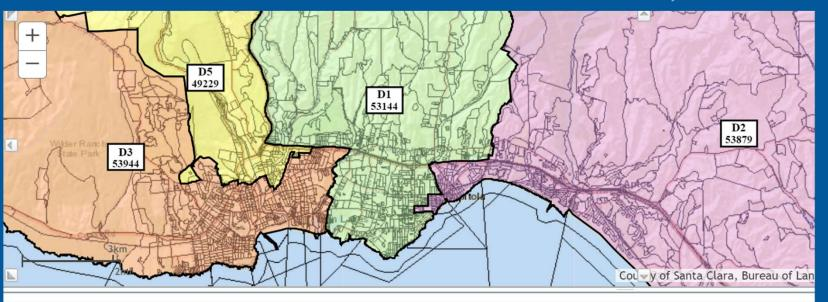




# Esri Redistricting Software



The totals for various demographic categories are summarized by district.



District	Color	Hide	Lock	TOTALHISP	TOTALHISP_P	TOTALNH	TOTALNH_P	WHITENH	WHITENH_P	BLACKNH
Unassigned				0	0.00	0	0.00	0	0.00	0
District 1				10,571	19.89	42,573	80.11	38,207	71.89	762
District 2				17,019	31.59	36,860	68.41	33,224	61.66	526
District 3				10,018	18.57	43,926	81.43	36,568	67.79	1,100
District 4				41,086	78.73	11,100	21.27	8,536	16.36	274
District E	[]		[1000]	E 200	10.07	12 024	00 00	20 042	PO 07	£ 4 0



## Links

### **Community Of Interest**

http://www.co.santa-cruz.ca.us/Redistricting2021/Outreach/CommunitiesofInterestForm.aspx

Census Data / Statewide Database

### **Esri Redistricting Solution**

- <u>https://www.esri.com/en-us/arcgis/products/esri-redistricting/overview</u>
- Link to software video

### Agenda Item 3.C Census Data for Redistricting (Official)



#### California adjusted population =271,353 (includes reallocated incarcerated persons)

District	Total Population	Target Population	Over - Under	Percent Over - Under	Hispanic or Latino	Not Hispanic or Latino
District 1	54,148	54,270.6	-122.6	-0.23	11,916	42,232
District 2	54,718	54,270.6	447.4	0.82	19,008	35,710
District 3	56,395	54,270.6	2,124.4	3.91	13,403	42,992
District 4	53,900	54,270.6	-370.6	-0.68	43,195	10,705
District 5	52,192	54,270.6	-2,078.6	-3.83	7,045	45,147

#### **Timeline:**

September 20, 2021: California's *Official* Redistricting Database was released.
September 24: We will have the official data loaded into the Esri Redistricting software.
Week of September 27<sup>th</sup>: Training for Commissioners on Esri Redistricting software.

## **Opportunity for Commissioner Discussion**